
Living Streets

Community Street Audit Report

Oldmeldrum March 2018



We are Living Streets Scotland, part of the UK charity for everyday walking. We want to create a walking nation where people of all generations enjoy the benefits that this simple act brings, on streets fit for walking.



Contents page

Page 3 - Executive Summary

Page 4 - Living Streets Scotland

Page 4 - Introduction

Page 5 - Map of area

Page 6 - Oldmeldrum and Area profile

Page 7 - Area findings

Page 19 - Recommendations

Page 21 - Action Plan

Page 24 - Contacts

Page 25 – Appendix

Executive Summary

We are Living Streets Scotland, (LSS), a part of the UK charity for everyday walking. We are working with Aberdeenshire Council Transport team, to help develop the Integrated Travel Town Masterplan, (ITTM), specifically looking at walking. We have previously worked with residents, groups and organisations in Inverurie. This year we have been working in Banchory as part of a larger suite of work taking in Stonehaven, Banff, Macduff, Oldmeldrum and Westhill.

The Transport team are working to produce an ITTM and LSS is supporting this work by looking at barriers and assets to walking, especially for the more vulnerable pedestrian. We have considered routes to key local trip generators within a town including amenities such as shops, schools, post office and GP. We considered the ease of access to public transport links on foot, e.g. bus stops and Rail stations where applicable.

Background to Oldmeldrum audit

The Community Street Audit in Oldmeldrum followed on from a workshop with representatives from Aberdeenshire Roads team, a local Councillor, representatives from the Access Panel and Community Council. The workshop attendees identified assets and barriers to walking around Oldmeldrum and their top priorities for change. This information was used to identify an audit route which included Market Square, South Road, Urquhart Rd, Distillery Road and Cowgate.

Barriers to walking on this route include:

- Narrow and missing footways for pedestrians in many places in Oldmeldrum
- Narrow or missing pavements on Urguhart Rd, Distillery Road and Cowgate.
- Lack of Dropped kerbs on South Road at Mill Road and at the top of Cowgate near Commercial Road.
- Poor footway surfaces on Urquhart Road and Albert Road.
- Wheelie bins blocking footways.

Recommendations for improvements include:

- Installing dropped kerbs at Mill Road and Wyverie Court
- Repair footway surfaces on Urquhart Road and Albert Road
- Install footway along distillery Road

Living Streets Scotland

We are Living Streets Scotland, part of the UK charity for everyday walking. We want to create a walking nation, free from congested roads and pollution, reducing the risk of preventable illness and social isolation and making walking the natural choice. We believe that a walking nation means progress for everyone. Our ambition is to enable people of all generations to enjoy the benefits that this simple act brings and to ensure all our streets are fit for walking.

Introduction

Living Streets Scotland, LSS, was initially asked to speak to local communities in Aberdeenshire to gather evidence for their Integrated Travel Town Masterplan. The Masterplan considers different aspects of active travel and public transport across Aberdeenshire.

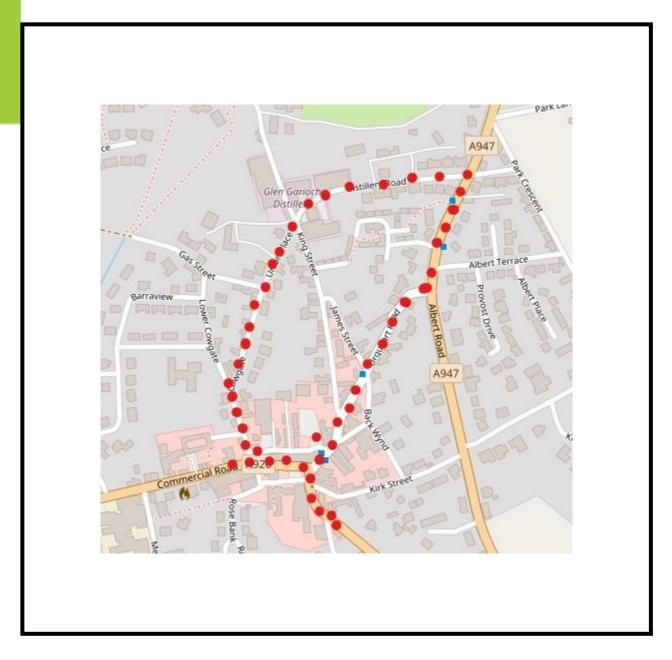
The Masterplan considers different aspects of active travel and public transport across Aberdeenshire, identifying actions to improve access to these travel choices and ensure they are better integrated, with the aim of encouraging fewer local journeys by car and an increase in journeys undertaken sustainably. Walking is the most popular active travel mode, and is always a stage in any journey undertaken by public transport. For this reason, Aberdeenshire Council asked LSS to take forward a small number of Community Street Audits examining barriers and assets for walking journeys on key routes in each community. Ensuring all members of a community are able to walk on local streets is a priority for both LSS and Aberdeenshire Council, and as such we focused much of our activity on engaging more vulnerable groups the elderly, the young and those with physical and/or sensory impairments.

The workshop was carried out on 12th January 2018, with 7 people in attendance. These included representatives from the Roads team, Councillor, Aberdeenshire Access Panel and Community Council. Assets and barriers were identified and priorities were discussed. A circular route from the Market Square to Albert Road, past the Distillery and back to the Square via Cowgate was identified to audit.

The Community Street Audit was conducted on February 2nd 2018. There were 5 people in attendance for the full length of the route;

- 2 members of the Access Panel
- 1 local resident that uses a mobility scooter
- 1 local Councillor
- 1 representative from LSS

Map of area



© OpenStreetMap contributors

The red route indicates the route reviewed

Oldmeldrum & Area profile

Oldmeldrum is approximately 19 miles north west of Aberdeen, it has a population of about 3200. Oldmeldrum has grown quite rapidly, seeing a 60% increase in population between 2001 and 2011. Unlike most Aberdeenshire towns, Oldmeldrum has a high percentage of younger residents and only 13% are aged over 65.

Oldmeldrum has a small town centre with a mixture of shops, a bank and the Town Hall. There is also a Primary School, Academy with community facilities and a Health Centre. Oldmeldrum is the home to one of Scotland's oldest working distilleries, Glen Garioch. This is a draw for tourism in the town, but brings a number of large HGVs through the town.

The town is medieval and has narrow streets with narrow or missing footways. This can make it difficult for pedestrians with poor mobility to access the town centre and local amenities.

Area findings

What Works Well

Oldmeldrum town centre is served by a variety of shops and businesses in a compact space. The Market Square has recently been upgraded and is a pleasing space to visit. It has new paving, a wide pedestrian area in front of the Town Hall, and bins and benches. There are amenities close to hand such as the bus interchange and public toilets. There is a wide footway on one side of Urquhart Road and a signalised crossing on Albert Road.



Town Hall in Market Square



Public toilets and bus stop



Bus stop



Bike stands

What Doesn't Work So Well

1 - Road layout and space allocation

The road layout at the Commercial Road car park and top of Cowgate is a confusing area for pedestrians and road users. The main issues are detailed below.

- There is a car park with 2 exits, this space is defined by a raised pavement to the west. One exit leads on to Commercial Road. It is set back and partially obscured by the Clydesdale Bank building. This makes it difficult for pedestrians crossing Commercial Road. The other exit leads to Cowgate, at the junction with Commercial Road. There is a lack of footways for pedestrians and cars approaching from 3 directions.
- There are 2 junctions off Commercial Road, near the car park. One to the Cowgate and the other to Market Square via Rosebank. This adds to the traffic moving in the area and danger for pedestrians that don't have a footway to walk on at the Cowgate junction.
- There is a zebra crossing that has poor visibility of oncoming traffic. Although Commercial Road is narrowed at the crossing to make it easier to cross, the sight line to the west is partially obscured by the Clydesdale bank building and by the corner to the east. The auditors were looking at the usage of the zebra crossing and saw several people crossing Commercial Road but none used the crossing.
- The Cowgate and area around car park has a lack of footways and dropped kerbs. This makes it difficult for pedestrians navigating the space, especially for residents and staff from the care home trying to access the shops and town centre.
- There is a lack of dropped kerbs on Commercial Road, heading from the Market Square westward towards Meldrum Primary School. This will make it difficult for pedestrians using wheelchairs and walking aids to get to and from the Market Square along the pavement.





Junction to Commercial Rd opposite Cowgate Looking east along Commercial Rd towards Market Square



Car park beside Clydesdale Bank

Footways along Cowgate at the Union Place end are discontinuous and pedestrians are forced to cross from side to side to avoid walking along the road. Near to the Care home on Lower Cowgate, there are a lot of parked cars, which auditors said were staff from the care home as well as local residents' cars. These cars further narrow the road and can make it difficult for pedestrians to access the footway. Many pedestrians will choose to walk down the carriageway rather than keep crossing sides.

At the Commercial Road end of the Cowgate there is a narrow footway that disappears towards the junction with Commercial Road. This footway is too narrow for wheelchairs or pushchairs.



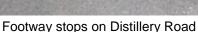
Cowgate, heading towards Commercial Road



Cowgate near Webster Court

As you head along distillery road, from Albert Road towards the distillery buildings, the footway disappears. The Distillery is the main tourist attraction in Oldmeldrum and it feels like it is tucked out of the way on a back road, with limited on street signage or information for pedestrians. The lack of footway means that pedestrians have to walk on the carriageway. There are no road markings or signage to warn drivers to expect pedestrians on the road. Although the road is quite narrow there are a number of large vehicles going to and from the Distillery, as these pass very close to pedestrians it can feel quite intimidating.







No footway on Distillery Road

The footway on one side of Urguhart road is very narrow. Urguhart Road forms part of the main route to and from the primary school. A school crossing on Albert Road, between Urguhart Road and Albert Terrace, directs children to the narrow footway side of Urquhart Road. This reduces the feeling of safety for children and parents walking to school. In order to access the wider footway, they are forced to cross the road, and then cross back again towards the Square. It would benefit pedestrians if the footway was widened for its length to allow children and parents to walk safely along Urguhart road.



Narrow footway on Urquhart Road

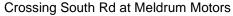
2 – Crossing points and desire lines

At the corner of Market Square, South Road and Major Lane there are no road markings. This area also has two bus stops, the public toilets and pharmacy. The auditors raised concerns that at times this junction was very busy and that as a pedestrian it was difficult to cross due to volume of traffic and confusion over who has priority at the junction, both for cars and pedestrians.

At the corner of Market Square crossing South Road towards Kirk Street, the dropped kerb is beside a drain, and on the Kirk Street side the footway is very narrow. For pedestrians using a wheelchair, mobility aid, or pushchair and going from the Market Square along South Road eastwards, access is extremely difficult.

On the north side of South Road, the footway narrows opposite the Spice Cottage. On the south side of the road there is a lack of dropped kerb at the junction with Mill Road. Pedestrians using a mobility aid need to either travel along the road or navigate the bins and raised kerbs to take a back route via Kirk Street.







Crossing South Rd, towards Kirk Street



Mill Road junction with South Road



Mill Road junction with South Road

Crossing Wyverie Court is difficult for less mobile pedestrians as there is no dropped kerb or tactile paving. Provision of an appropriate and accessible crossing facility is essential at this location as there is sheltered housing on Wyverie Court. Sheltered housing residents can be expected to be older; potentially to be living with a variety of health conditions; and to likely experience some degree of sensory or mobility impairment.



Crossing Wyverie Court

A zebra Crossing on Commercial Road at the entrance to Market Square is across a narrowed, raised part of the road.

Auditors noted that the crossing can feel unsafe as pedestrian views of traffic coming from the west are poor and cars can feel like they are travelling too fast. Although pedestrians have priority at zebra crossings, more vulnerable pedestrians may feel that they don't want to step on to it until they are sure drivers are going to stop.



Zebra crossing on Commercial Road

Crossing Distillery Road is difficult for visually impaired or less able pedestrians as there is no tactile paving at the dropped kerbs and the carriageway is in a poor state of repair.





Crossing Distillery Rd

Crossing Distillery Rd

3 – Footway surfaces and obstructions

Bins and raised kerbs at entrance to Kirk Street obstruct the footway for pedestrians in wheelchairs or pushchair users. This would be a shortcut along South Road, missing out the narrowed footways and missing dropped kerbs, but is often blocked.



Wheelie bins obstructing Kirk Street

There are metal barriers at Kirk Street at the path at South Road. Pedestrians taking this route to head eastward along South Road are sometimes blocked from passing through the barriers by parked vehicles, especially if they use a wheelchair or pushchair.



Metal barriers at end of Kirk St

The railings and footway surface at Market Square corner with South Road make it difficult to pass if using a wheelchair or pushchair. The footway surface is poorly maintained and litter gathers against the barriers edge.





Railings and path on South Rd beside Meldrum Arms

There are several places along Urquhart Road where the footway surface is poor and narrowed. This makes it difficult for wheelchair users to progress along the street without crossing back and forth across the road. Frailer pedestrians are at risk of tripping on the uneven surface.

Urquhart road footway surfaces.









Albert Road footway between Urquhart Road and Wyverie Court, there are areas where the surface is in need of repair.





Albert Road footway surfaces

4 - Maintenance and enforcement

The newly upgraded Market Square footway outside Meldrum Motors has been damaged by vehicles parking illegally on the footway.



Market Square footway in front of Meldrum Motors

There was considerable flooding at recycling point in Baker Street car park. This made recycling bins inaccessible unless people were wearing wellington boots, as water was several inches high in places.



Flooding at the recycling bins in Baker Street car park

Auditors stated that there is often pavement parking on Distillery Road, even where driveways were empty. This forces pedestrians on to the road, which may be problematic if they use a wheelchair, walking aid or pushchair as they may have to back track to find a suitable dropped kerb.



Pavement parking on Distillery Road

5 - Traffic

Although the traffic around the audit route was travelling fairly slowly, it felt much faster and more dangerous due to the lack of pavements along roads or the narrow width of pavements.

6 - Aesthetics

There is a statue of a fisherman which is a point of interest in Oldmeldrum. It is situated near the Market Square at the car park for the Spice Cottage. There is more that could be made of this space to make it inviting for visitors.



Fisherman statue

Conclusion

Managing speeds and traffic volumes, as well as better parking enforcement could help to make the town centre feel less 'vehicle heavy' and improve the experience of

pedestrians in the shorter term. This is especially important as pedestrians often have no choice but to walk on the road due to narrow or otherwise inadequate footways.

Longer term, changes to road layout and including widening pavements and providing kerb build outs where possible; removing obstacles such as bins from pedestrian space; and considering shared use designs for town centre streets where pedestrian movement is clearly prioritised has the potential to improve pedestrian feelings of safety on town centre streets.

Recommendations

Quick win - to be completed this financial year, Medium term - to be completed next financial year, Long term - awaiting funding source before action can be taken

Area/Issue	Recommended Action	Level of Action Quick Win/ long Term	Responsibility/ Involvement
1 – Road layout and space allocation	 1 – Install footway along Distillery Road 2 – Install footway along Cowgate 3 – Look at introducing parking restrictions on Cowgate and Lower Cowgate in the vicinity of West Bank House Care Home 4 – Repair and widen footways along the west side of Urquhart Rd 5 – Add 'warning pedestrians on the road' signs along Distillery Road 6 – Look into options for adding footway and dropped kerbs around the carpark near the Clydesdale Bank 	1 – Long term 2 – Long term 3 – Medium term 4 – Long term 5 – Medium term 6 – Long term	Aberdeenshire Council
2 – Crossing Points and desire lines	1 – Investigate options to aid pedestrians crossing at the Market Square end of Urquhart Road, between bus stops	1 – Long term	Aberdeenshire Council
3 – Footway Surfaces and obstructions	1 – Install dropped kerbs crossing Mill Road at junction with South Road 2 – Install dropped kerbs crossing Wyverie Court at junction with Albert Road 3 – Install tactile paving crossing Distillery Road at junction with Albert Road 4 – Repair the carriageway on Distillery Road at junction with Albert Road 5 – Work to find a solution to trade bins blocking Kirk Street near South Road 6 – Repair footway surface at corner of Meldrum Motors and South Road, near barriers 7 – Repair footway surfaces on Urquhart Road 8 – Repair footway surfaces on Albert Road, between Urquhart Road and Wyverie Court 9 – Repair the footway surface in Market Square in front of Meldrum Motors opposite the car park	1 – Medium term 2 – Medium term 3 – Medium term 4 – Medium term 5 – Quick win 6 – Quick win 7 – Quick win 8 – Quick win 9 – Quick win	Aberdeenshire Council

Area/Issue	Recommended Action	Level of Action Quick Win/ long Term	Responsibility/ Involvement
4 – Maintenance and enforcement	 1 – Look at introducing parking restriction in front of the house nearest the metal barriers opposite Mill Road 2 – Clear/unblock the drains at the recycling point in the Baker Street car park 3 – Enforce parking restrictions in the town, especially double yellow parking in the Market Square and pavement parking 	1 – Medium term 2 – Quick win 3 – Quick win	Aberdeenshire Council, Police Scotland
5 – Traffic	1 – Investigate making town centre 20mph speed limit	1 – Long Term	Aberdeenshire Council
6 – Aesthetics	1 – Tidy the area around the Fisherman statue on South Road	1 – Medium term	Aberdeenshire Council, community council and business owners

Action Plan

Action	Responsibility	Timescale
Install footway along Distillery Road	Aberdeenshire Council roads team, Distillery owners, Home owners	Awaiting funding source
Look at introducing parking restrictions on Cowgate and Lower Cowgate in the vicinity of West Bank House Care Home - Consult with Care home staff, management and visitors - Consult with home owners - Consult with community council	Aberdeenshire Council roads team.	Next financial year
Investigate options to aid pedestrians crossing at the Market Square end of Urquhart Road, between bus stops - Consult with local residents and community council	Aberdeenshire Council roads team, local community council	This financial year
Install signs warning of pedestrians in the road, on Distillery Road	Aberdeenshire Council roads team	Next financial year
Investigate making Oldmeldrum town centre a 20mph speed limit - Consult with local residents and community council - Consult with local business owners	Aberdeenshire Council roads team	Next financial year
Install dropped kerbs crossing Mill Road at junction with South Road	Aberdeenshire Council roads team.	Next financial year

Responsibility	Timescale
Aberdeenshire Council roads team.	Next financial year
Aberdeenshire Council roads team.	Next financial year
Aberdeenshire Council roads team.	Next financial year
Aberdeenshire Council roads team and refuse team, local business owners	This financial year
ar Aberdeenshire Council roads team.	Next financial year
Aberdeenshire Council roads team.	Next financial year
verie Aberdeenshire Council roads team.	Next financial year
Aberdeenshire Council roads team.	Next financial year
	Aberdeenshire Council roads team. Aberdeenshire Council roads team. Aberdeenshire Council roads team and refuse team, local business owners Aberdeenshire Council roads team. Aberdeenshire Council roads team. Aberdeenshire Council roads team.

Action	Responsibility	Timescale
Look at introducing parking restriction in front of the house nearest the metal barriers opposite Mill Road	Aberdeenshire Council roads team, homeowners	This financial year
Clear/unblock the drains at the recycling point in the Baker Street car park	Aberdeenshire Council roads team.	This financial year
Enforce parking restrictions in the town, especially double yellow parking in the Market Square and pavement parking	Aberdeenshire Council roads team.	This financial year
Tidy/upgrade the area around the Fisherman statue on South Road - Work with local businesses and community council to clear area - Add signage to give information for visitors	Aberdeenshire Council roads team.	Next financial year

Contacts

This report is being submitted to:

- Aberdeenshire Council Transport team
- Local Councillors and workshop participants

Contacts:

Avril McKenzie, Living Streets Scotland avril.mckenzie@livingstreets.org.uk

Appendix

Workshop Feedback not included in audit

King Street between the Distillery and the Bypass

This road is not adopted and has fallen into bad repair. There are no pavements on this road. Distillery lorries sometimes attempt to use it and this degrades the surface further.

Junction with Albert Road and Kirk Brae

There is no crossing here but children cross this busy road to get to school.

• Street light on Kirk Brae too dark

Residents have complained that the new LED lights are too dark and they don't feel safe.

• Lack of signage for visitors

Auditors felt there was a lack of signage to local attractions for visitors.

• Map of accessible routes

As many of the streets have very narrow footways it would be useful to have a map of accessible routes around the town for people with mobility issues and sensory impairment.

South Road

scope for Bus stop bay to be built as a traffic calming measure. Currently 20mph limit

• Car Park off Baker Street

Commuters use this free car park all day, blocking spaces for local short time users. Hopefully this will improve when the bus hub is built.

Community Street Audit Findings

Map Ref	Location	Findings	Effect on walking	Heading
	Outside Morris's Hotel to the Market Square	Tactile paving on one side, narrow footway, flush to carriageway on the corner on the other side.	Hard to see approaches from Morris's Hotel side.	Crossing points and desire lines
	Rosebank up to the Square	Raised carriageway makes crossing road easy in wheelchair	Encourages walking to/from square	Footway surfaces and obstructions
	Car Park on Market Square	Recently upgraded, good space but parking on DYL on access road.	Is a good space but new access footway in front of Meldrum Motors broken due to pavement parking. Cars leaving car park have had minor accidents with DYL parked cars.	Maintenance and enforcement

Map Ref	Location	Findings	Effect on walking	Heading
	Town Hall on the Market Square	Good space, recently upgraded.	Encourages pedestrians as a destination.	Aesthetics
	Footway in front of Meldrum Motors	Pavement parking has broken the newly laid footway.	Maintenance of footway makes for a trip hazard for pedestrians	Maintenance and enforcement.
	Crossing point from Market Square to Kirk Street.	Tactile paving is near drain cover, could be hazardous for wheelchair users as they may get stuck. Footway on far side is to a narrow footway at the corner of a building. This is a busy main road (A920) with corner and junctions.	Intimidating place to cross the road	Crossing points and desire lines

Map Ref	Location	Findings	Effect on walking	Heading
	Entrance to Kirk St from South Rd near Sqare	Narrow footways and double level footway/carriageway	Difficult to access Kirk Street in wheelchair or mobility scooter	Footway surfaces and obstructions
	Entrance to Kirk Street from South Road at the Square	Bins obstruct footway access	Difficult to access for wheelchair and pushchair users.	Footway surfaces and obstructions
	South Road heading away from the Square.	Narrow footway at corner with barrier/railing. Badly maintained footway	Difficult to access in wheelchair or with buggy	Footway surfaces and obstructions

Map Ref	Location	Findings	Effect on walking	Heading
	South Road heading away from the Square.	Narrow footway at corner with barrier/railing. Badly maintained footway	Difficult to access in wheelchair or with buggy	Footway surfaces and obstructions
	Entrance to Kirk Street opposite Mill Road	There are railings at the exit to South Road, these are often blocked by parked vehicles, making wheelchair/pushchair access difficult or impossible. The Footway at the corner of the House is reduced in width making wheelchair access impossible.	It is difficult to access South Road from the square on either side. One side the footway is too narrow to pass in wheelchair. The other side is narrowed and only passable in some wheelchairs/scooters. Access via Kirk street is often obstructed either by bins at one end or vehicles in front of the barriers at the other.	Footway surfaces and obstructions
	South Road, fisherman statue	Statue is a tourist destination	Not placed in an accessible place and not very appealing surroundings – car park for restaurant on corner.	Aesthetics

Map Ref	Location	Findings	Effect on walking	Heading
	Mill Road junction with South Road	No dropped kerb on one side of the road.	Wheelchair users would have difficulty accessing South Road.	Crossing points and desire lines
	South Road, past Mill Rod	Traffic calming parking spaces on South Road.	The traffic calming only works when there are actually cars parked along the side of South Road (A920).	Road layout and space allocation
	Bus Stop on Urquhart Road	Good bus stop and transport links	Access to public transport, near the market square.	Facilities and signage

Map Ref	Location Bus stop at Urquhart Road	Findings Dropped kerb crossing to/from bus stop	Effect on walking Dropped kerbs on both sides. Busy road with no defined priority, difficult to cross.	Heading Facilities and signage
	Urquhart Road and King Road junction	Narrow footway on one side of Urquhart Road, wider on the other side. Crossing of Albert Road leads school pupils down to the narrow side of Urquhart Road.	Pedestrians either walk down narrow footway or cross main road. Wheelchair and pushchair users would have to cross to wide footway.	Road layout and space allocation
	Urquhart Road	Poorly maintained footway surface	Maintenance of footway makes for a trip hazard for pedestrians	Maintenance and enforcement.

Map Ref	Location	Findings	Effect on walking	Heading
	Public toilets on Urquhart Road	Bus stop outside toilets could obstruct the footway if people waiting for bus.	Good facility but entrance could be obstructed by people waiting for bus.	Facilities and signage
	Urquhart Road	Poorly maintained footway on the road.	Makes it difficult for pedestrians with reduced mobility.	Maintenance and enforcement
	Bike stand in Urquhart Road car park	Covered bike stand	Useful cycle storage to support local active travel by bike.	Facilities and signage

Map Ref	Location	Findings	Effect on walking	Heading
	Urquhart Road car park	Disabled parking spaces	Good access to parking near the market square	Facilities and signage
	Urquhart Road car park recycling facility	This whole area is flooded making it impossible to access on foot.	Difficult to access recycling	Footway surfaces and obstructions
	Crossing Urquhart Road at the junction with Albert Road	There are 2 crossing points with dropped kerbs. This one is furthest away from Albert Road, with poor sightlines on to Albert Road	Pedestrians may cross here as they feel traffic would be slower, although poor junction visibility.	Crossing points and desire lines

Map Ref	Location	Findings	Effect on walking	Heading
	Crossing Urquhart Road at the junction with Albert Road	There are 2 crossing points with dropped kerbs. This one is nearest to Albert Road, with better sightlines on to Albert Road	Pedestrians may cross here as there is good sightlines down Albert Road, but traffic may be faster at this point.	Crossing points and desire lines
	Pedestrian crossing on Albert Road	This is a good crossing, although less mobile pedestrians may struggle to cross within given time.	Crossing takes pedestrians on to Urquhart Road on to the side with narrow footway.	Crossing points and desire lines
	Albert Road between Urquhart Road and Wyverie Court	Poorly maintained footway	May cause trip hazard for less mobile pedestrians	Footway surfaces and obstructions

Map Ref	Location	Findings	Effect on walking	Heading
	Crossing Wyverie Court	No dropped kerbs at junction, Wyverie Court has sheltered housing at on end.	Lack of dropped kerb may cause access issues for less mobile residents of the sheltered housing. Pedestrians have to use dropped kerbs for driveways	Crossing points and desire lines
	Albert Road, past Wyverie Court	Poorly maintained footway	May cause trip hazard for less mobile pedestrians	Footway surfaces and obstructions
	Distillery Road crossing	Dropped kerbs but no tactile paving. Poorly maintained carriageway	Difficult for visually impaired to cross	Footway surfaces and obstructions

Map Ref	Location	Findings	Effect on walking	Heading
	Distillery Road crossing	Dropped kerbs but no tactile paving. Poorly maintained carriageway	Difficult for visually impaired to cross	Footway surfaces and obstructions
	Distillery Road	Poorly maintained carriageway	Difficult for pedestrians crossing	Maintenance and enforcement
	Distillery Road	Footway stops halfway down	Pedestrians forced either on to carriageway or to cross to other footway	Footway surfaces and obstructions

Map Ref	Location	Findings	Effect on walking	Heading
	Distillery Road	Car parked on footway	Pedestrians forced on to the carriageway	Maintenance and enforcement
	Distillery Road	Car park for distillery visitors	Parking allows access for disabled visitors	Facilities and en
	Distillery Road	Lack of footway for pedestrians	Pedestrians are forced to walk on the road, this is a busy road in the tourist season	Road layout and space allocation

Map Ref	Location Care Home on	Findings	Effect on walking	Heading Read layout and apage
	Cowgate	Lack of parking for staff and visitors to the care home. They park on the surrounding streets	Parking obstructs pedestrians and cars. By narrowing the road	Road layout and space allocation
	Cowgate	Narrow footway towards the top of the road	Narrow footway and parked cars may force pedestrians on to the carriageway. Wheelchairs and pushchairs have to go on the carriageway	Road layout and space allocation
	Cowgate	Narrow footway towards the top of the road	Narrow footway and parked cars may force pedestrians on to the carriageway. Wheelchairs and pushchairs have to go on the carriageway	Road layout and space allocation

Map Ref	Location	Findings	Effect on walking	Heading
	Car Park on Commercial Road in front of the Legion	This has 2 entrances/exits and raised footway/kerbs to define spaces. Nearby Cowgate junction and zebra crossing. The car park exit on to Commercial Road is set back from the corner of the building, making it difficult for motorists to see oncoming traffic and people crossing on the zebra. Pedestrians on the zebra crossing will not see cars emerging from the car park.	Difficult to know which is the route a pedestrian should safely take to cross to zebra crossing or to cross Commercial St. Pavements are routinely ignored and pedestrians cross on the carriageway at the junction at the top of Cowgate.	Crossing points and desire lines.
	Zebra crossing on Market Square	The Zebra crossing is very close to car park exit, with poor sight lines.	Pedestrians often ignore the zebra crossing and cross at the top of the Cowgate or further up towards the Urquhart Road junction.	Crossing points and desire lines.



For more information contact Living Streets Scotland

Thorn House 5 Rose Street Edinburgh EH2 2PR

Telephone: 0131 243 2645

Email: Scotland@livingstreets.org.uk

Funded by

